



Presentation to 2019 Small Business Forum

June 5, 2019

Brazos Valley EDC Overview



Our Mission and Funding Partners

The Brazos Valley Economic

Development Corporation strives

to help companies

LAUNCH GROW LOCATE

in the region through its planning and support activities without regard to municipal boundaries.



Our Private Investors



Invest Brazos Valley is the BVEDC's private sector voice.

Investors include business leaders from:

- Real estate
- Finance
- Healthcare
- Manufacturing
- Construction
- Professional Services



Meet Our Team



Erin Gough Office Manager

Steve FullhartCommunications

Chuck Martinez
Business Development

Matt Prochaska President/CEO

Tim Neeley
Business Development

Audrey Schroyer Marketing

Regional Advantages

Location Advantage



- ➤ Positioned in the center of the "Texas Triangle" – made of Houston, Dallas/Fort Worth and San Antonio – the Brazos Valley provides access to some of the largest markets in the country
- ➤ The Texas Triangle mega-region has more than 18 million population and projected to reach over 35 million by 2050
- ➤ More than 70% of Texas' population resides in the Texas Triangle
- > Distances to major markets


Houston	85 Miles
Austin	85 Miles

Dallas150 Miles

San Antonio150 Miles



Headquarters of Texas A&M University & System

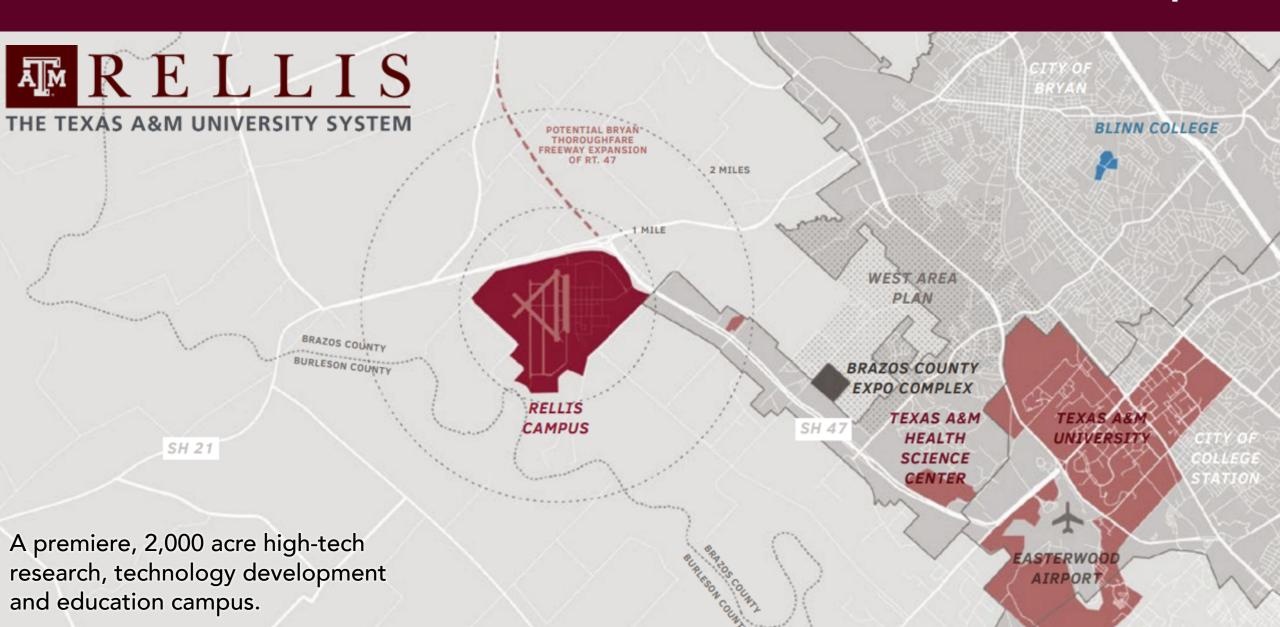








Texas A&M University System - RELLIS Campus



Texas A&M University System - RELLIS Campus



- Seamless pathway between Blinn College's two-year degree education to A&M System institutions' four-year and graduate degree educations
- Alliance with industry partners allows RELLIS to tailor curriculums to meet industry needs



Transportation & Connectivity

Regional Mobility Authority Approved





On May, 30, the Texas Transportation Commission gave formal approval for the new Brazos County Regional Mobility Authority (RMA)



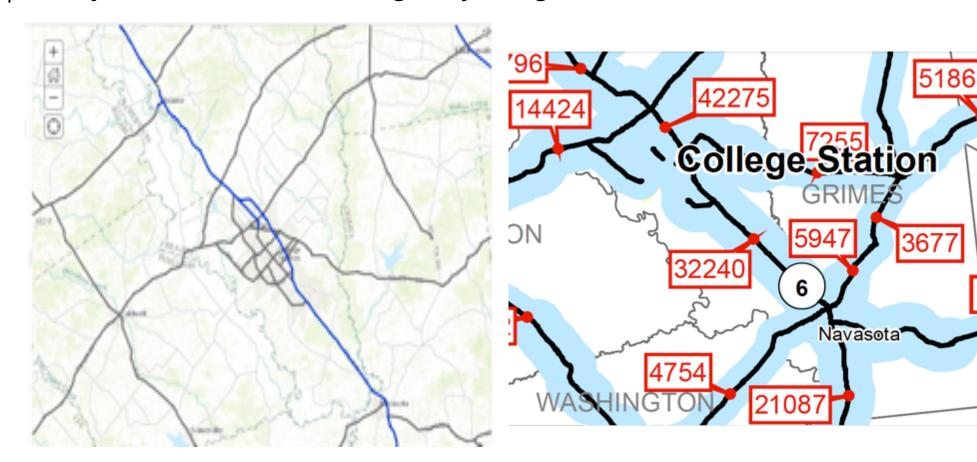
Highway Transportation

Source: Texas Freight Mobility Plan, 2016 Total Traffic Flowband

30

WA

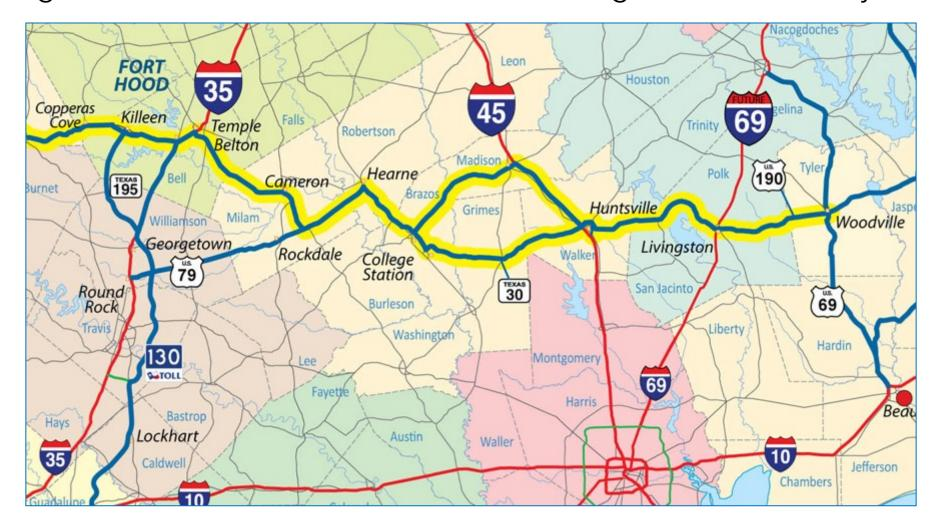
Widening and other improvements of State Highway 6 to maintain the region's only primary route on the Texas Highway Freight Network





Highway Transportation

Final routing of I-14 as the Central Texas Corridor through the Brazos Valley





Rail Transportation

Map: TxDOT







Following Texas Central Railway's developments...



Business Development

2018 Announced Projects



























Information reflects community-wide project activity as reported by the Category 1 Funding Partners and the BVEDC. The intent of these metrics is to be inclusive of all primary-industry economic development projects for the Brazos Valley.

TOTAL IMPACT



New Jobs 558



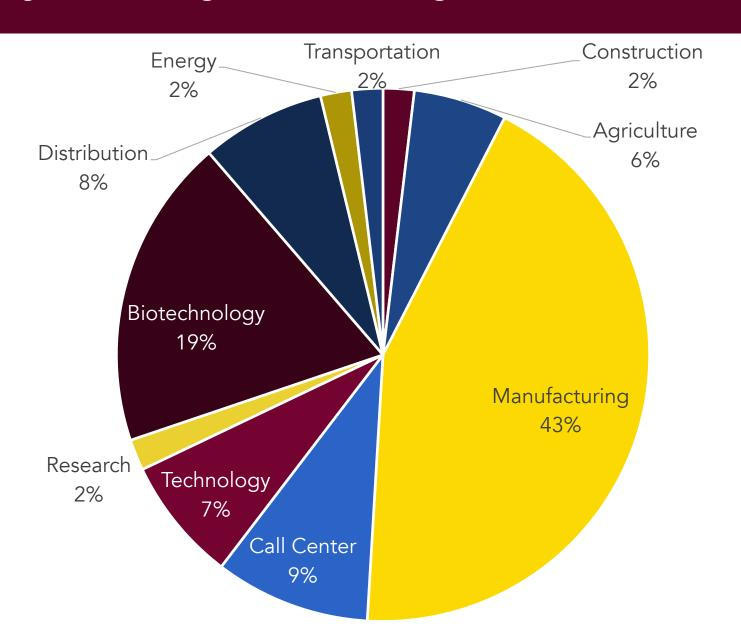
CapEx



Occupied Space (New)

276k sf

Active Projects by Industry





2019 Active Projects by the Numbers (YTD)

(through April 30, 2019)

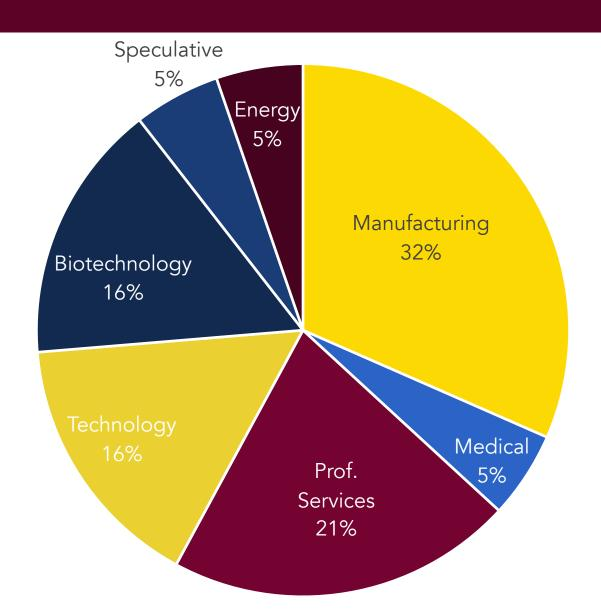


Average Size & Scope of Active Projects Occupied **New Jobs Timing** Space (New) 273 days \$90.7M 98.75 31.8k sf

Information reflects community-wide project activity as reported by the Category 1 Funding Partners and the BVEDC. The intent of these metrics is to be inclusive of all primary-industry economic development projects for the Brazos Valley.

CapEx

Active Projects by Industry

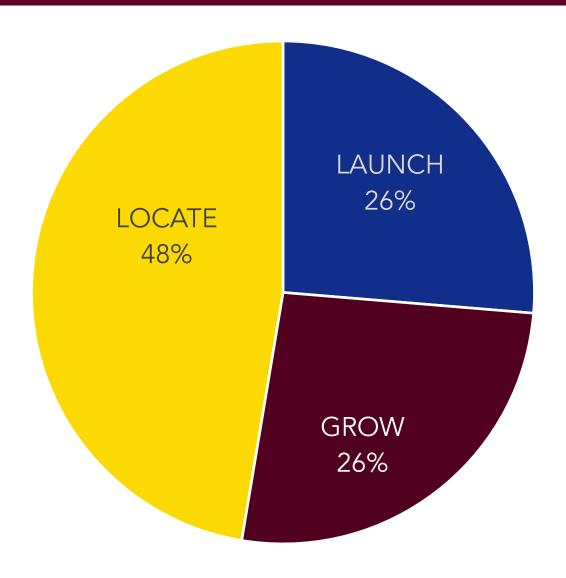


(through April 30, 2019)



Active Projects by Program Area

(through April 30, 2019)



2019 Announced Projects

(through April 30, 2019)













Information reflects community-wide project activity as reported by the Category 1 Funding Partners and the BVEDC. The intent of these metrics is to be inclusive of all primary-industry economic development projects for the Brazos Valley.





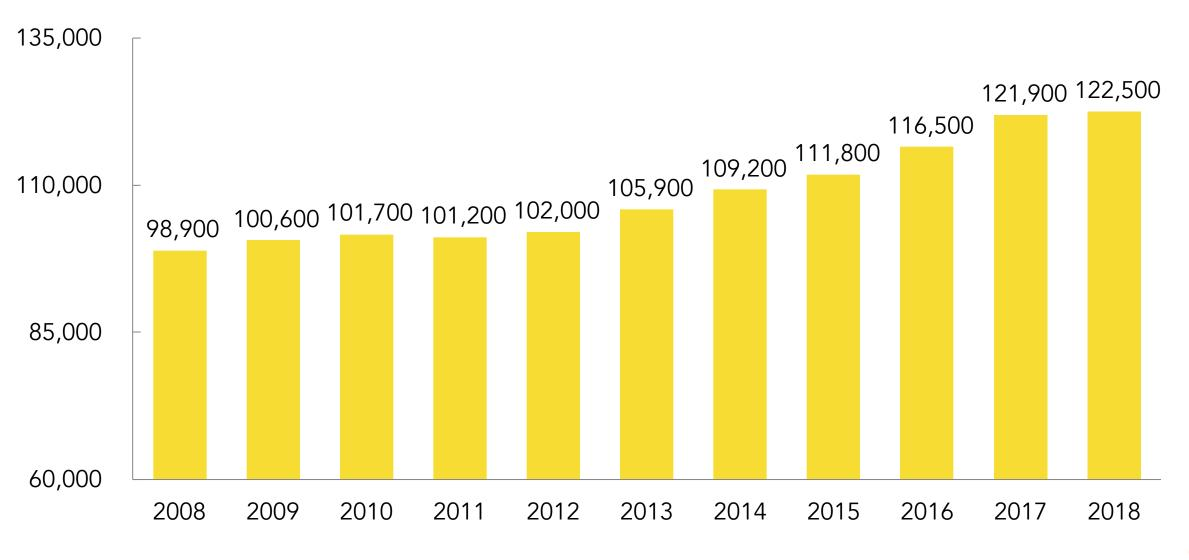




Population & Workforce

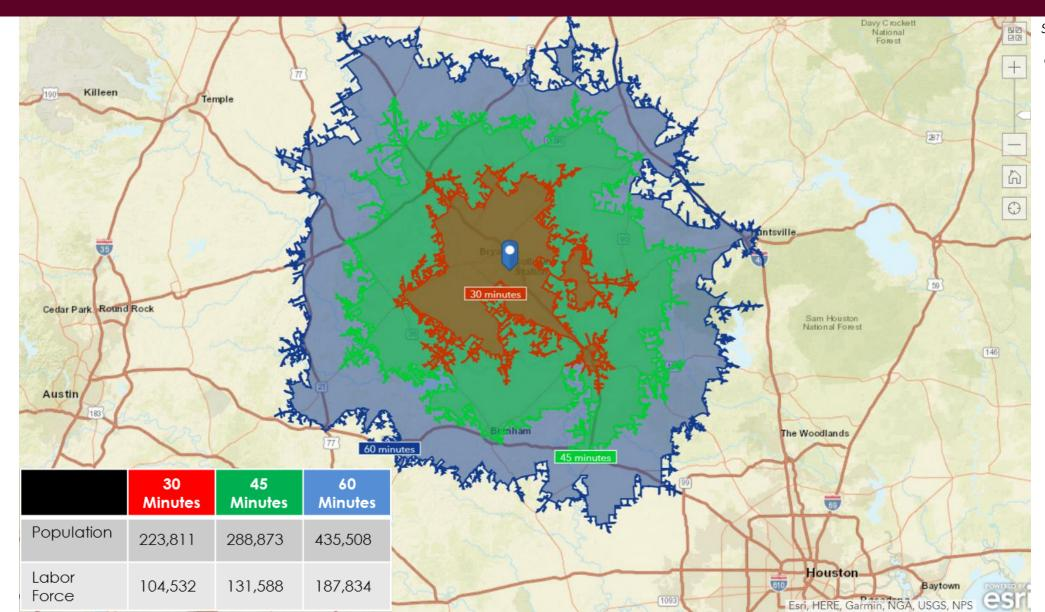
College Station/Bryan MSA Employment Estimates

Source: Texas Workforce Commission, LMCI (2018 data is through March)





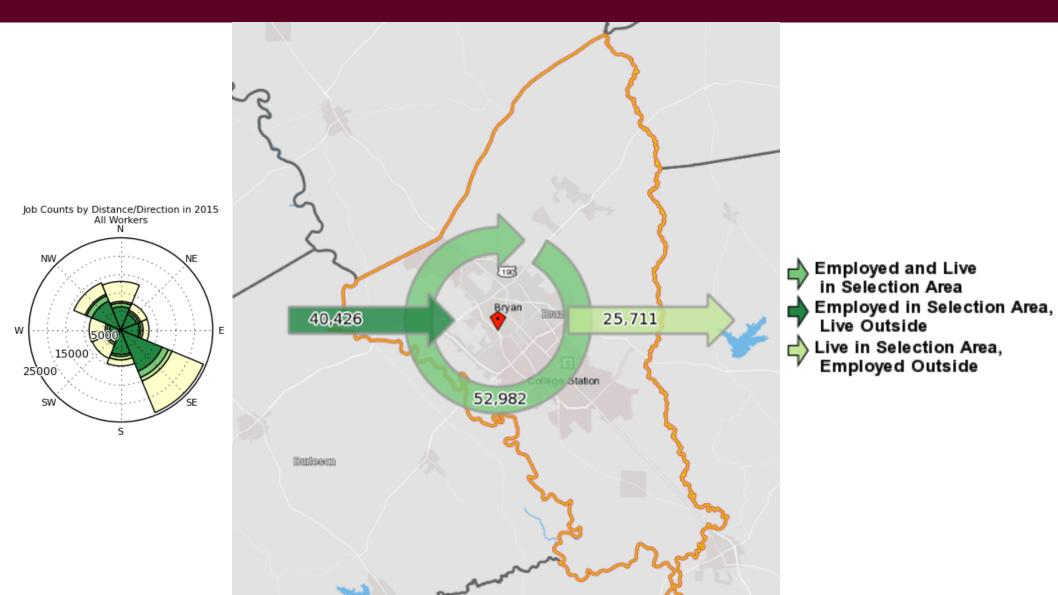
Labor Pool by Drive Time



Source: US Census, American Community Survey

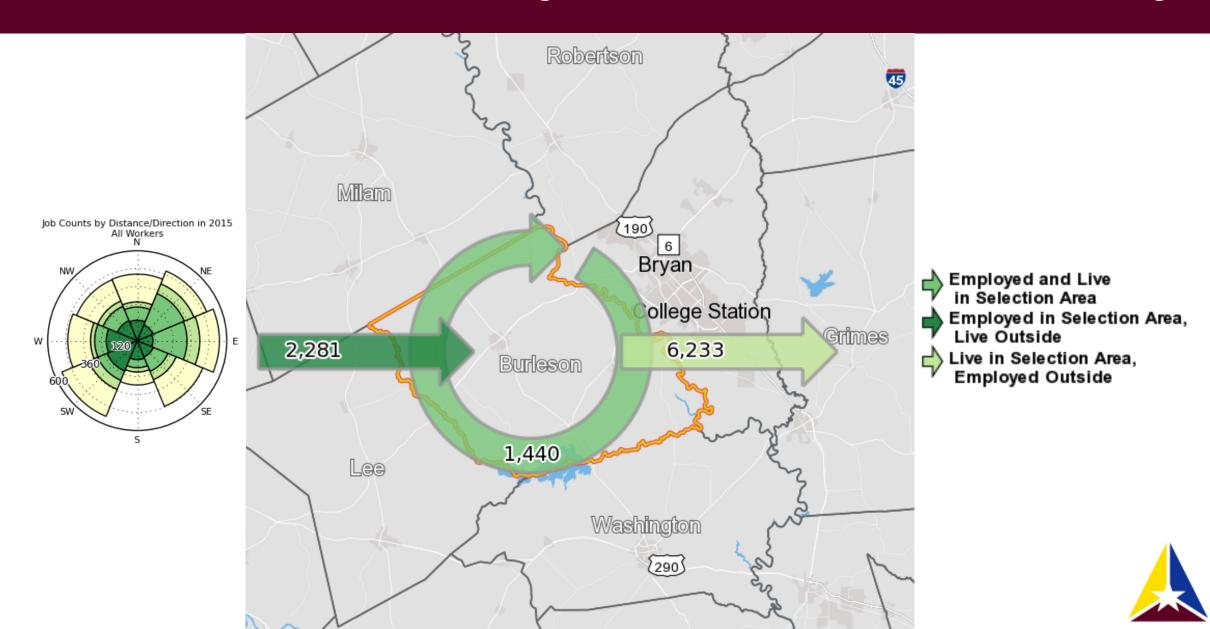


Inflow/Outflow Primary Jobs: Brazos County

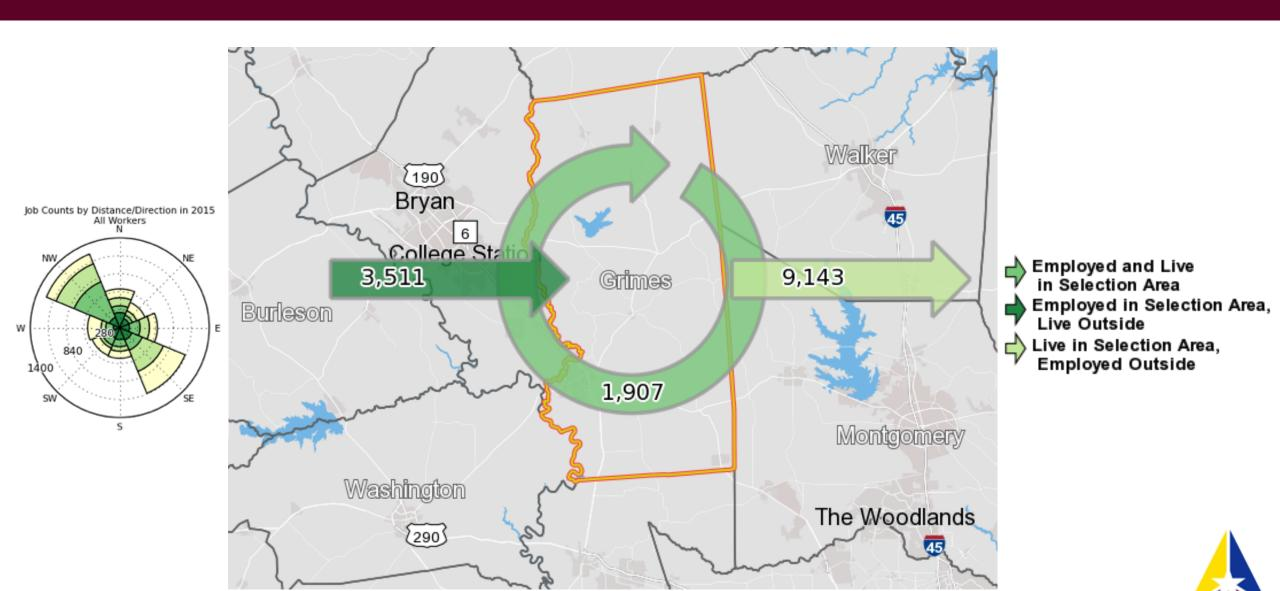




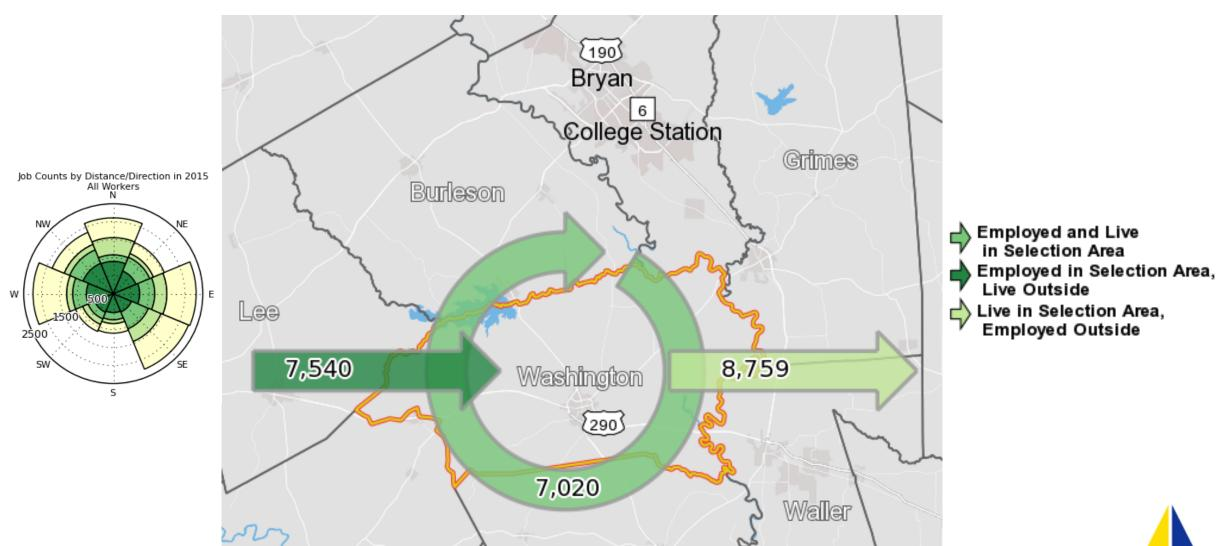
Inflow/Outflow Primary Jobs: Burleson County



Inflow/Outflow Primary Jobs: Grimes County



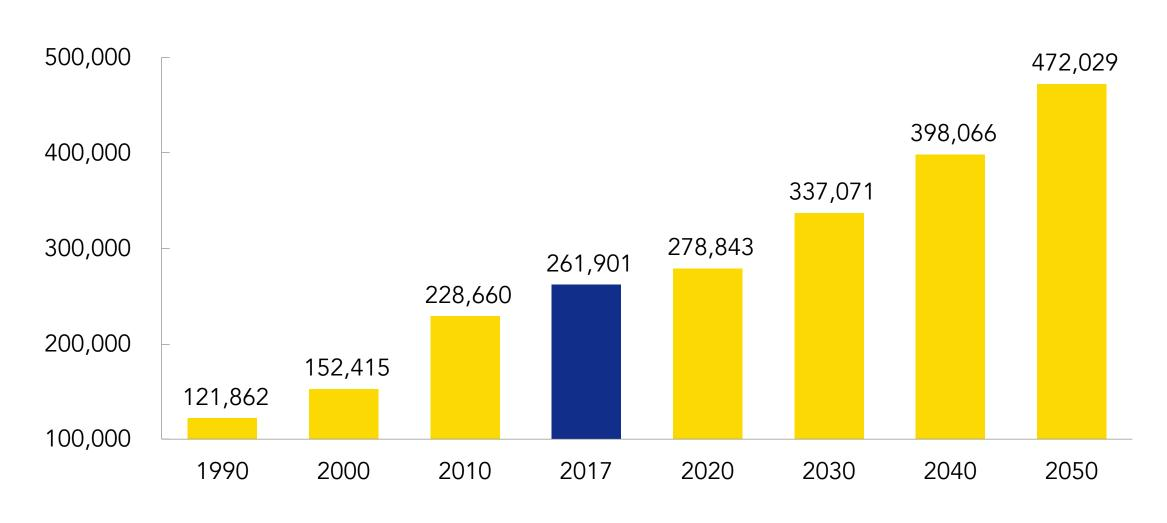
Inflow/Outflow Primary Jobs: Washington County





College Station/Bryan MSA Population

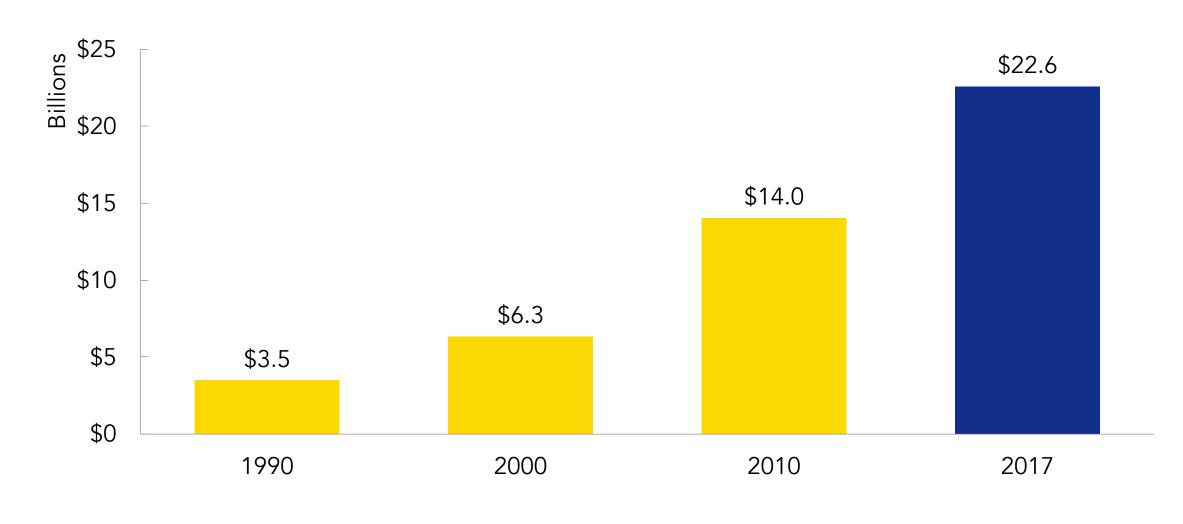
Source: Texas Workforce Commission, 1.0 Migration Scenario (2017 Data from THHS)





Brazos Co. Property Appraisal (Gross Market Value)

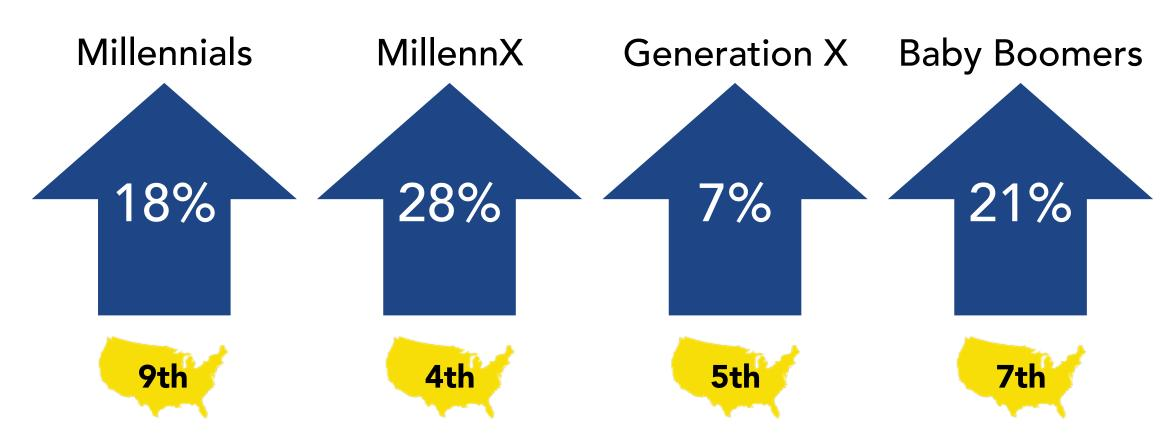
Source: Brazos County Appraisal District





Future Focused: Gen Z

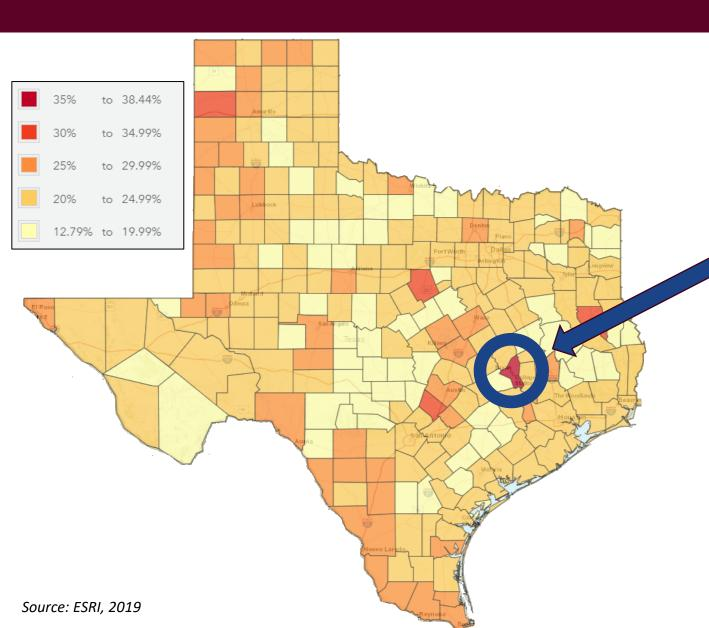
CS-B Workforce Population Growth (2012-17)



Among 274 "Small" U.S. Metro Areas (U.S. Census Data/Headlight Data)



Coming Soon: Generation Z (Born 1999-2016)



2023 Generation Z Population (Est.)

Brazos County: 97,714 (38.44% of population)

Gen Z will make up a higher percentage of Brazos County's population than any other county in Texas.



Generation Z vs. Millennials



Generation Z

- 5 screens
- Communicate with images
- Create things
- Future-focused
- Realists
- Want to work for success

Millennials

- 2 screens
- Communicate with text
- Share things
- Present-focused
- Optimists
- Want to be discovered

Source: Atlas Insight, LLC



Responding to Generation Z

- Job creation
- Support training and education
- Enhance physical and digital infrastructure
- Provide competitive wages
- Promote diversity and inclusion



Economic Indicators

Tracking Growth: "Economic Indicators"

FIGURE 1. COLLEGE STATION-BRYAN BUSINESS-CYCLE INDEX

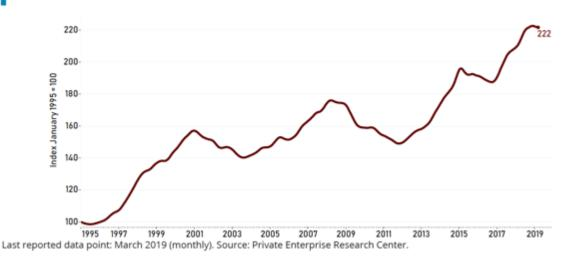
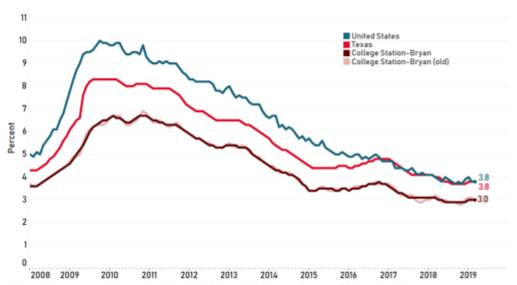


FIGURE 3. UNEMPLOYMENT RATE





Report released monthly

Visit brazosvalleyedc.org and click "Economic Indicators"



Seasonally adjusted. Last reported data point: March 2019 (monthly). Source: Bureau of Labor Statistics

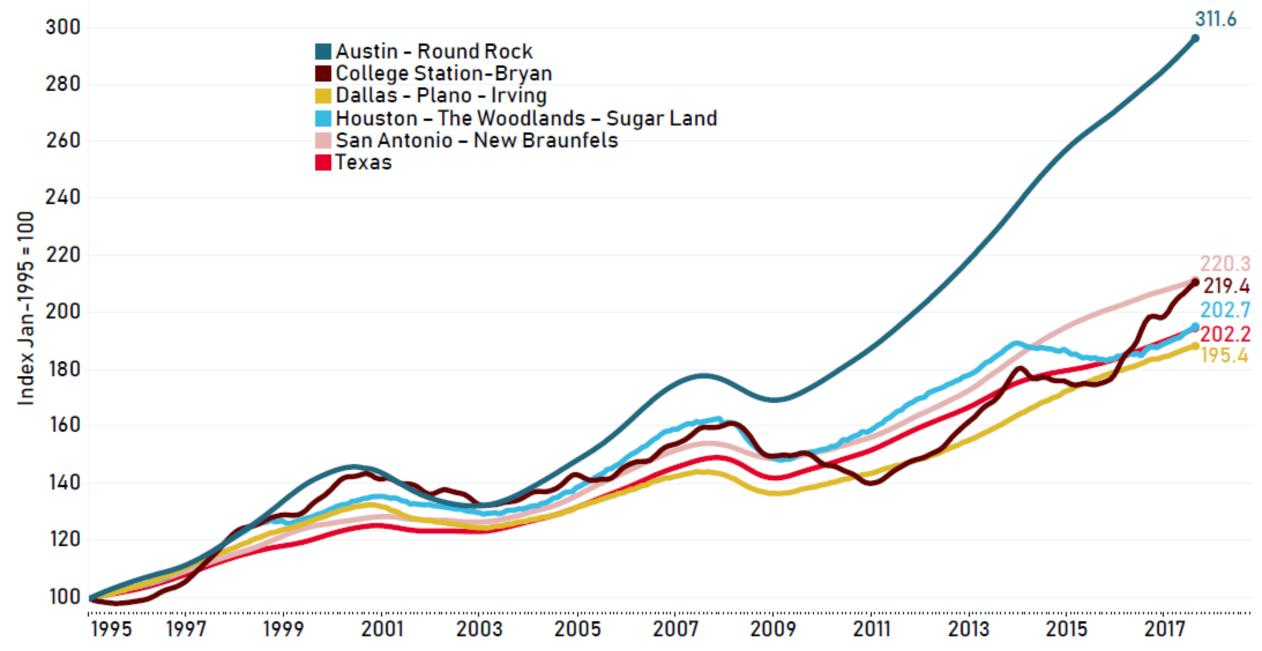
Calculating the CS-B Business-Cycle Index



Based on Models from the Federal Reserve Bank of Dallas

- Unemployment Rate
- Nonfarm Employment
- Real Wages
- Real Taxable Sales

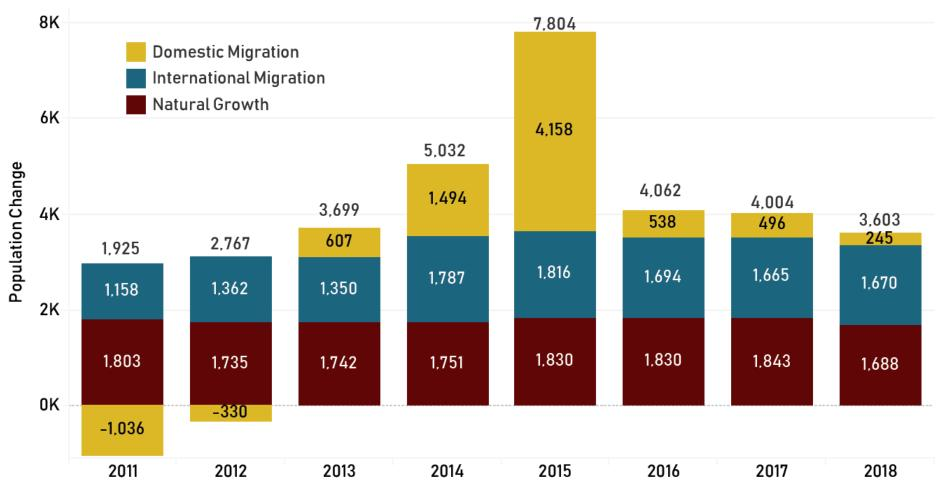


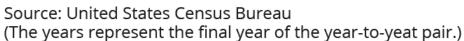


Last reported data point: November 2018 (monthly). Sources: Federal Reserve Bank of Dallas, Metro Business-Cycle Indexes, rebased to January 1995; Private Enterprise Research Center, College Station-Bryan.

Economic Indicators May Feature: Population

FIGURE 5. COMPONENTS OF POPULATION GROWTH IN COLLEGE STATION-BRYAN FOR 2011-2018







Economic Development Strategy

Brazos Valley Economic Development Strategy

LOCAL INVOLVEMENT AND OWNERSHIP



- Steering committee
- 1,500+ respondents to online survey
- 8 focus groups
- 12 one-on-one interviews with stakeholders



Brazos Valley Economic Development Strategy


RECRUITMENT TARGET SECTORS



Applied Research and Development




Professional and Technical Services



Engineered Materials and Components

Brazos Valley Economic Development Strategy

brazosvalleystrategy.com





In the Brazos Valley Campaign


Economic Development Marketing Campaign

MADE IN THE BRAZOS VALLEY

- LIFE IN THE BRAZOS VALLEY
 - BE IN THE BRAZOS WALLEY

- Videos shared on the BVEDC website, YouTube and social media
- Written components







brazosvalleyedc.org



Brazos Valley Economic
Development Corporation



@brazosvalleyedc



@brazosvalleyedc



@brazosvalleyedc



SAVE THE DATE

2019 BRAZOS VALLEY BUSINESS SUMMIT







TEXAS A&M HOTEL AND CONFERENCE CENTER





Questions?

Matt Prochaska mprochaska@brazosvalleyedc.org