
Chatham Advanced Manufacturing Site


The Site

Located in central North Carolina, the 1,802acre site is fully-controlled and available for immediate development.


LEARN MORE



- Wolfspeed (EDC Project Hibernian) Large Semiconductor Plant
- Silicon carbide manufacturer
- Clean energy economy electric vehicle process
- 1800 jobs by 2030
- \$5 Billion investment over 8 years
- Phase 1 is a foundry lots of cooling water




- The state budget includes funding for public utilities to facilitate a potential project at CAM
- Randolph County EDC approached the City of Asheboro to consider a waterline extension
- A combination of utility service providers can supply the CAM Site in the event a project of this significance is landed



- Working with NCDEQ
- North Carolina government is providing \$125 million for project
- \$70 million for site prep
- \$55 million for utilities City of Asheboro gets bulk of funds
- Siler City gets \$4-5 million for sewer upgrades for this project
- Asheboro will distribute funds for water line

Project Wolfspeed Update		
<u>Year</u>	Water Flow (GPD)	
2024	420,000	
2025	840,000	
2026	1.25	
2027	1.67	
2028	2.51	
2029	3.34	

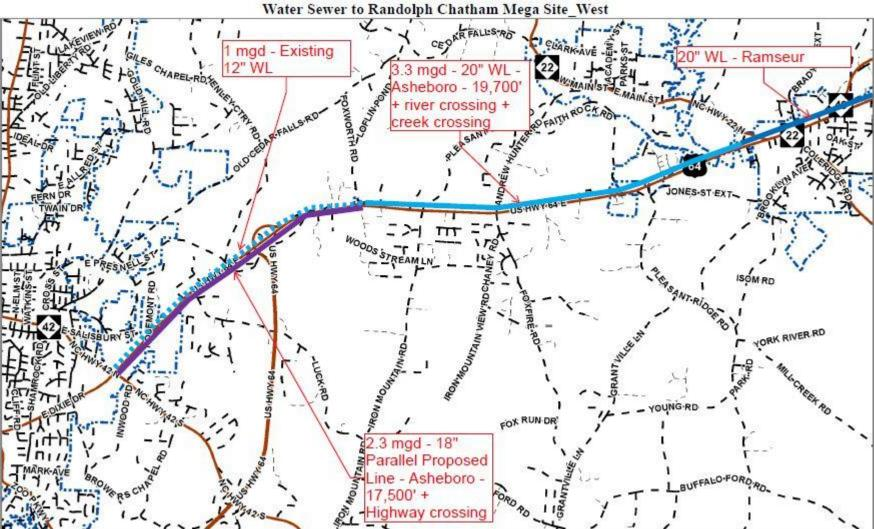


- Siler City can meet needs temporarily
- Sewer Treatment Capacity is a much greater challenge




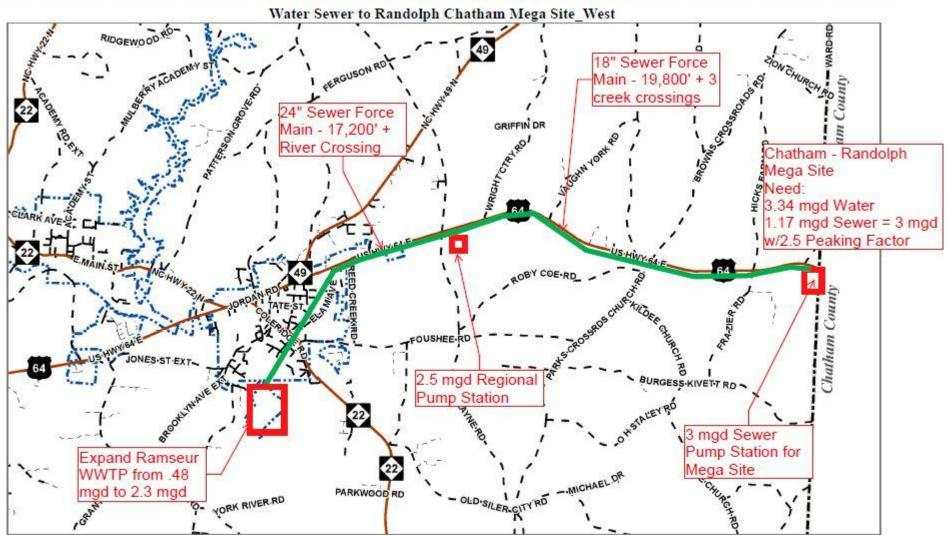
- Asheboro has contracted with Piedmont Triad Regional Council to provide:
 - Technical Assistance
 - Coordinate with other jurisdictions and partners, including other utility providers and Randolph County – Possibly establish Eastern Randolph Water Authority
 - Formulate & establish strategic plan
 - Establish the necessary development agreements
 - Work with Engineering Consultant(s)






CITY OF **Project Wolfspeed Update** N O Exactly where you want to be. Water Sewer to Randolph Chatham Mega Site West RIDGEWOOD FERGUSON RL 4.3 mgd - 24" WL -Ramseur - 24.000' + 4 creek crossings 1 3.3 mgd - 20" WL -GRIFFIN DR Ramseur - 17,000' Cateo 1 creek crossing - Asheboro Chatham - Randolph Mega Site 5 Need: 3.34 mgd Water CHAR 1.17 mgd Sewer OBY COE-RD OUSHEE ONES-ST-EXT RO BURGESS-KIVETT RI 1 mgd - Existing 12" WL - Ramseur S ANT ABON ALDER CHUR -MICHAEL OF PARKWOOD RD YORK RIVER RD OLD SILER CITY RD






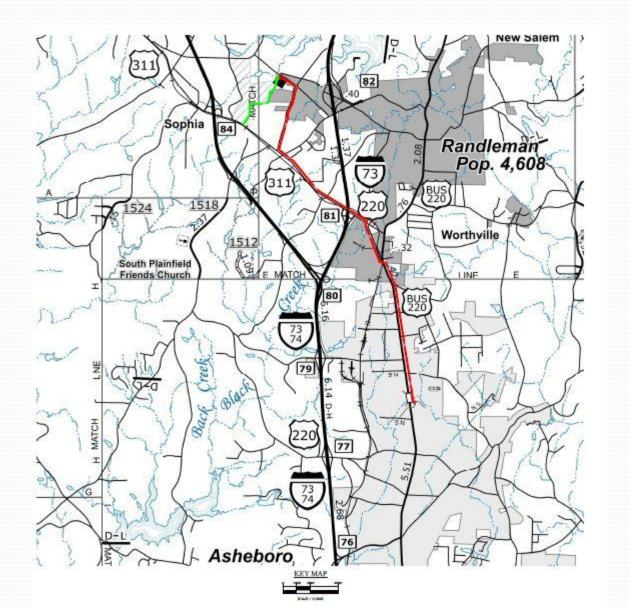


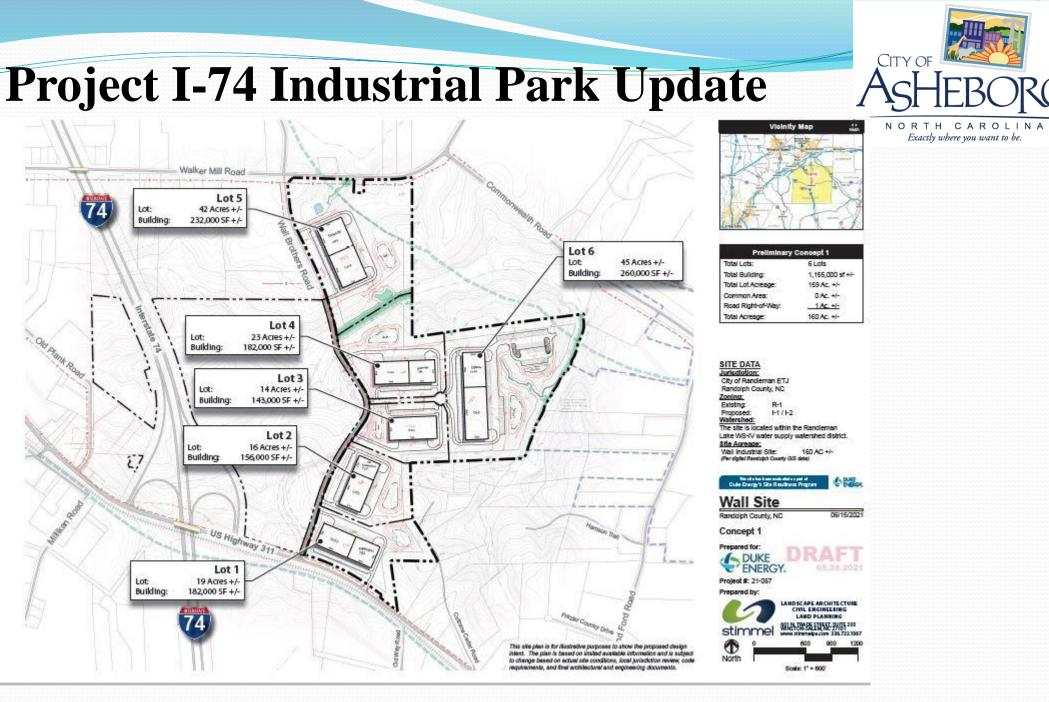
- Wall Family property at intersection of I-74 and Hwy 311
- Approximately 160 acres for industrial development
- Samet Corporation is representing family with the EDC
- Randleman is unable to provide sewer but will provide water through PTRWA



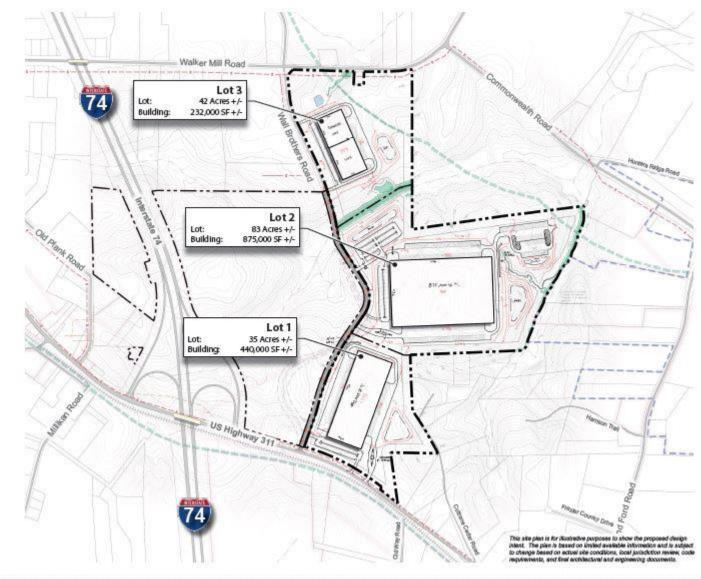
- Randolph County is financing sewer improvements
- Asheboro will take ownership and operation of sanitary sewer lift station
- Randleman will take over ownership and operation of gravity sewer system
- Samet will build spec building for industrial use

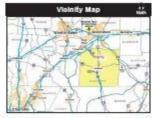












Preliminary Concept 2			
Total Lots:	3 Lots		
Total Building:	1,547,000 sf +/-		
Total Lot Acreage:	160 Ac. +/-		
Common Area:	0 Ac. +/-		
Road Right-of-Way:	0.Ac. +/-		
Total Acreage:	160 Ac. +/-		

SITE DATA		
Jurisdiotion:		
City of Randk	eman ETJ	
Randolph Co		
Zoning:		
Existing	R-1	
Proposed:	F1/F2	
Waterched:		
The site is loc	ated within th	he Randleman
		natershed district
Site Apreade:		1999,202,207
		160 AC +/-
(Par digital Rand)		
1. C.		20-



Wall Site

Randolph County, NC 05/15/2021

Concept 2

Prepared for: DUKE ENERGY, 05.28.202 Project #: 21-057

Prepared by:





